COOPERATION IN COMBATING IUU FISHING

AUSTRALIA

(Northern Waters)

Cindy Bravos Manager, International Compliance Operations

cindy.bravos@afma.gov.au

22 MAY 2014

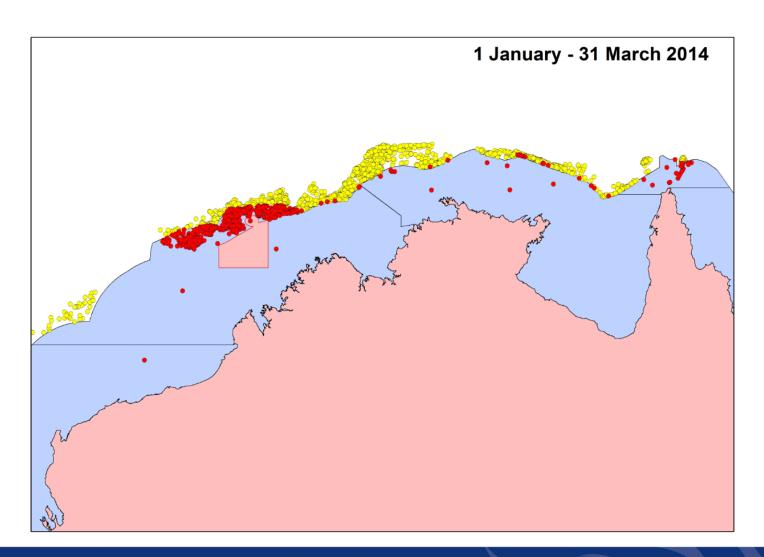


Australian Fishing Zone

- Out to 200 nautical miles
- 9 million km² in area (3rd largest in the world)
- Antarctic to tropical regions
- Shared boundaries
 - Indonesia
 - Timor-Leste
 - PNG
 - Solomon Islands
 - New Caledonia
 - New Zealand
 - France



Vessel Sightings (First quarter 2014)



Current IUU Threats

- Illegal fishing in AFZ by foreign flagged vessels
 - Clams
 - Trepang
 - Reef Fish
- Large scale illegal fishing north of the AFZ by foreign flagged vessels





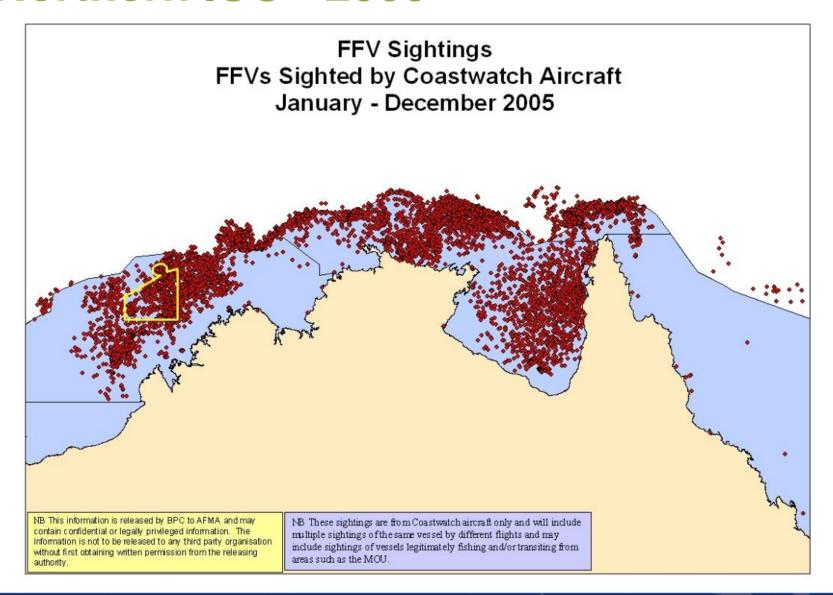




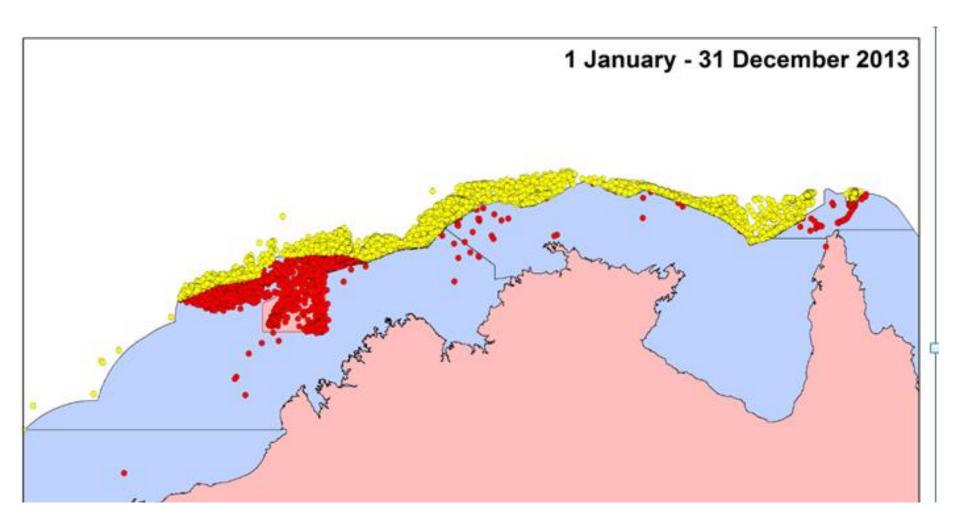




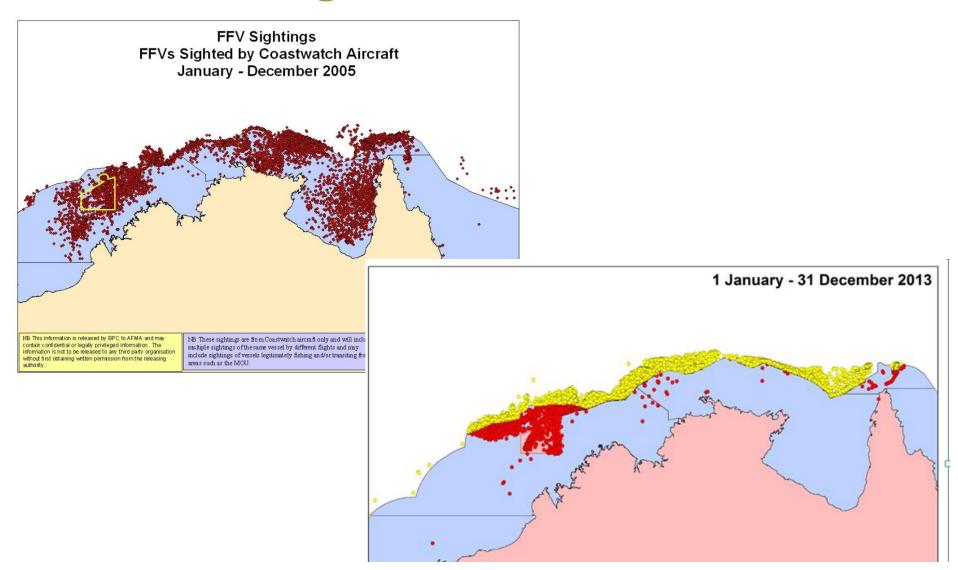
Northern IUU - 2005



Northern IUU - 2013



How did we get from here to here?



AFMA's MCS Tool Box





Voluntary compliance

 understanding of the rules/regulations & the reasons for them

Deterrents

- inspection & monitoring
- investigation of offences
- prosecutions (fines/goal)
- vessel forfeiture



- cooperative patrols
- information sharing
- flag state responsibility
- capacity building
- requests for assistance











Voluntary Compliance

- **Education Program**
 - on the water
 - post apprehension
 - in-country







Deterrents

- Whole of government response
- Border Protection Command (multi agency) undertake planning, surveillance & intelligence analysis
- Specialist fisheries officers on patrols & to undertake investigations
- Increased penalties for offences including custodial sentences
- Rapid repatriation of fishers
- Vessel disposal













Regional Cooperation



RPOA-IUU MCS Sub-Regional Group

- Arafura & Timor Seas (Indonesia, PNG, Timor-Leste, Australia)
- Key IUU issues
 - Illegal fishing by foreign flags
 - Illegal transhipment (both unlicensed and licensed motherships/fishing vessels)
 - IUU operators using each others waters to avoid patrol vessels
- Meets annually to develop action plan for the year ahead based on IUU activities that can be addressed cooperatively by 2 or more countries
 - Operational activity
 - Flag state responsibility
 - Capacity building opportunities



Op Dog Leg

- 45 individual vessels sighted in the Area of Operation
- 58% of vessels sighted in PNG waters suspected of illegal fishing
- 64% of vessels sighted in Indonesian waters suspected of illegal fishing

Area of Surveillance Indonesian EEZ PNG EEZ (Dogleg) Australian EEZ Cape York Peninsular

OUTCOMES

- Diplomatic representations by Indonesia to flag state of IUU vessels
- PNG assessing whether to do the same
- Action taken against own flagged vessels



Coordinated/Cooperative Patrols

- Indonesia Australia
- Australia PNG
 - air surveillance
 - surface platforms
 - fisheries officers







Information Sharing/ Multi Country Responses

- CCAMLR IUU vessels regularly sighted by Australia transiting between Southern Ocean & South East Asia
- Sightings reported to RPOA-IUU member countries through the Secretariat
- Request made to deny port entry if possible or at a minimum inspect
- Success stories in Malaysia,
 Singapore & Indonesia (including Spain taking action against own nationals)





Response to requests for assistance

 AFMA responds to requests for assistance to investigate IUU vessels attempting to unload catch in South East Asia







2013: IUU Thunder – Benoa, Indonesia (\$4 mill)

Capacity Building Australia - Indonesia

- Fisheries Officer
 Exchange Program
- Fisheries
 Management/MCS/Governance Training
- MMAF Crew training during port visits



Capacity Building Australia - Papua New Guinea

 Australia - PNG National Fisheries Officer exchange program

- Assistance with SOP Development
- Trainers provided for FFA Investigation and Prosecution Workshop & Investigation and Prosecution workshop, National Fisheries College





Capacity Building Australia - Timor-Leste

- Fisheries Officer
 Exchange Program
- Assistance with development of NPOA-IUU





Thank You

